National Parks and Wildlife Service

Conservation Objectives Series

Cullahill Mountain SAC 000831



An Roinn Tithíochta, Rialtais Áitiúil agus Oidhreachta Department of Housing, Local Government and Heritage National Parks and Wildlife Service, Department of Housing, Local Government and Heritage,

90 King Street North, Dublin 7, D07 N7CV, Ireland.

Web: www.npws.ie E-mail: natureconservation@housing.gov.ie

Citation:

NPWS (2021) Conservation Objectives: Cullahill Mountain SAC 000831. Version 1. National Parks and Wildlife Service, Department of Housing, Local Government and Heritage.

Series Editors: Rebecca Jeffrey and Christina Campbell ISSN 2009-4086

Introduction

The overall aim of the Habitats Directive is to maintain or restore the favourable conservation status of habitats and species of community interest. These habitats and species are listed in the Habitats and Birds Directives and Special Areas of Conservation and Special Protection Areas are designated to afford protection to the most vulnerable of them. These two designations are collectively known as the Natura 2000 network.

European and national legislation places a collective obligation on Ireland and its citizens to maintain habitats and species in the Natura 2000 network at favourable conservation condition. The Government and its agencies are responsible for the implementation and enforcement of regulations that will ensure the ecological integrity of these sites.

A site-specific conservation objective aims to define favourable conservation condition for a particular habitat or species at that site.

The maintenance of habitats and species within Natura 2000 sites at favourable conservation condition will contribute to the overall maintenance of favourable conservation status of those habitats and species at a national level.

Favourable conservation status of a habitat is achieved when:

- its natural range, and area it covers within that range, are stable or increasing, and
- the specific structure and functions which are necessary for its long-term maintenance
- exist and are likely to continue to exist for the foreseeable future, and
- the conservation status of its typical species is favourable.

The favourable conservation status of a species is achieved when:

• population dynamics data on the species concerned indicate that it is maintaining itself on a long-term basis as a viable component of its natural habitats, and

• the natural range of the species is neither being reduced nor is likely to be reduced for the foreseeable future, and

• there is, and will probably continue to be, a sufficiently large habitat to maintain its populations on a long-term basis.

Notes/Guidelines:

1. The targets given in these conservation objectives are based on best available information at the time of writing. As more information becomes available, targets for attributes may change. These will be updated periodically, as necessary.

2. An appropriate assessment based on these conservation objectives will remain valid even if the targets are subsequently updated, providing they were the most recent objectives available when the assessment was carried out. It is essential that the date and version are included when objectives are cited.

3. Assessments cannot consider an attribute in isolation from the others listed for that habitat or species, or for other habitats and species listed for that site. A plan or project with an apparently small impact on one attribute may have a significant impact on another.

4. Please note that the maps included in this document do not necessarily show the entire extent of the habitats and species for which the site is listed. This should be borne in mind when appropriate assessments are being carried out.

5. When using these objectives, it is essential that the relevant backing/supporting documents are consulted, particularly where instructed in the targets or notes for a particular attribute.

Qualifying Interests

* indicates a priority habitat under the Habitats Directive

000831 Cullahill Mountain SAC

6210 Semi-natural dry grasslands and scrubland facies on calcareous substrates (Festuco-Brometalia) (* important orchid sites)

Supporting documents, relevant reports & publications

Supporting documents, NPWS reports and publications are available for download from: www.npws.ie/Publications

NPWS Documents

Year :	2007		
Title :	Grasslands monitoring project 2006		
Author :	Dwyer, R.; Crowley, W.; Wilson, F.		
Series :	Unpublished report to NPWS		
Year :	2013		
Title :	Irish semi-natural grasslands survey 2007-2012		
Author :	O'Neill, F.H.; Martin, J.R.; Devaney, F.M.; Perrin, P.M.		
Series :	Irish Wildlife Manuals, No. 78		
Year :	2018		
Title :	The monitoring and assessment of three EU Habitats Directive Annex I grassland habitats		
Author :	Martin, J.R.; O'Neill, F.H.; Daly, O.H.		
Series :	Irish Wildlife Manuals, No. 102		

patial data sources			
Year :	2018		
Title :	Grasslands Monitoring Survey 2015-2017		
GIS Operations : Dataset clipped to the SAC boundary. Expert opinion used as necessary to reso arising			
Used For :	6210 (map 2)		

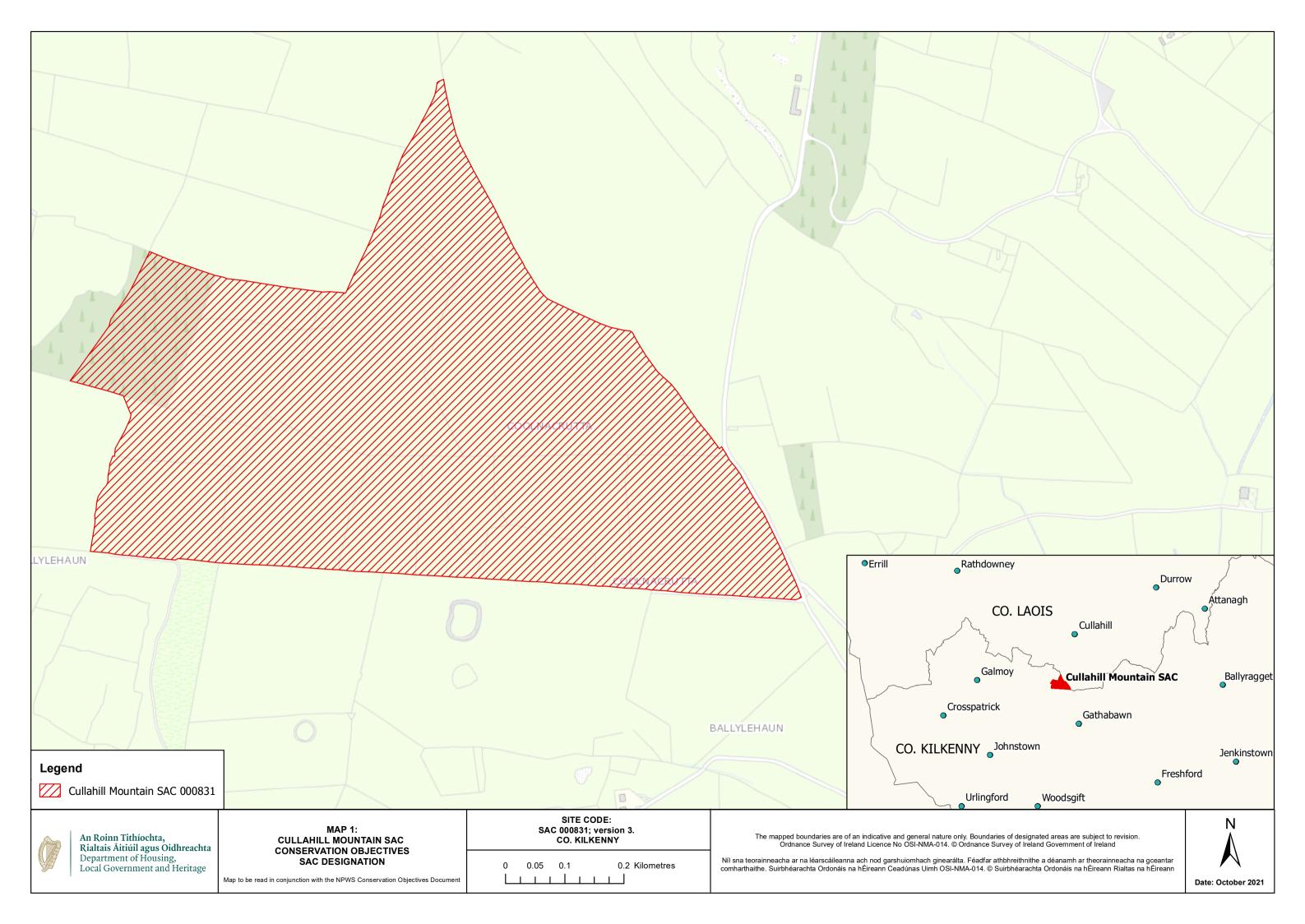
Conservation Objectives for : Cullahill Mountain SAC [000831]

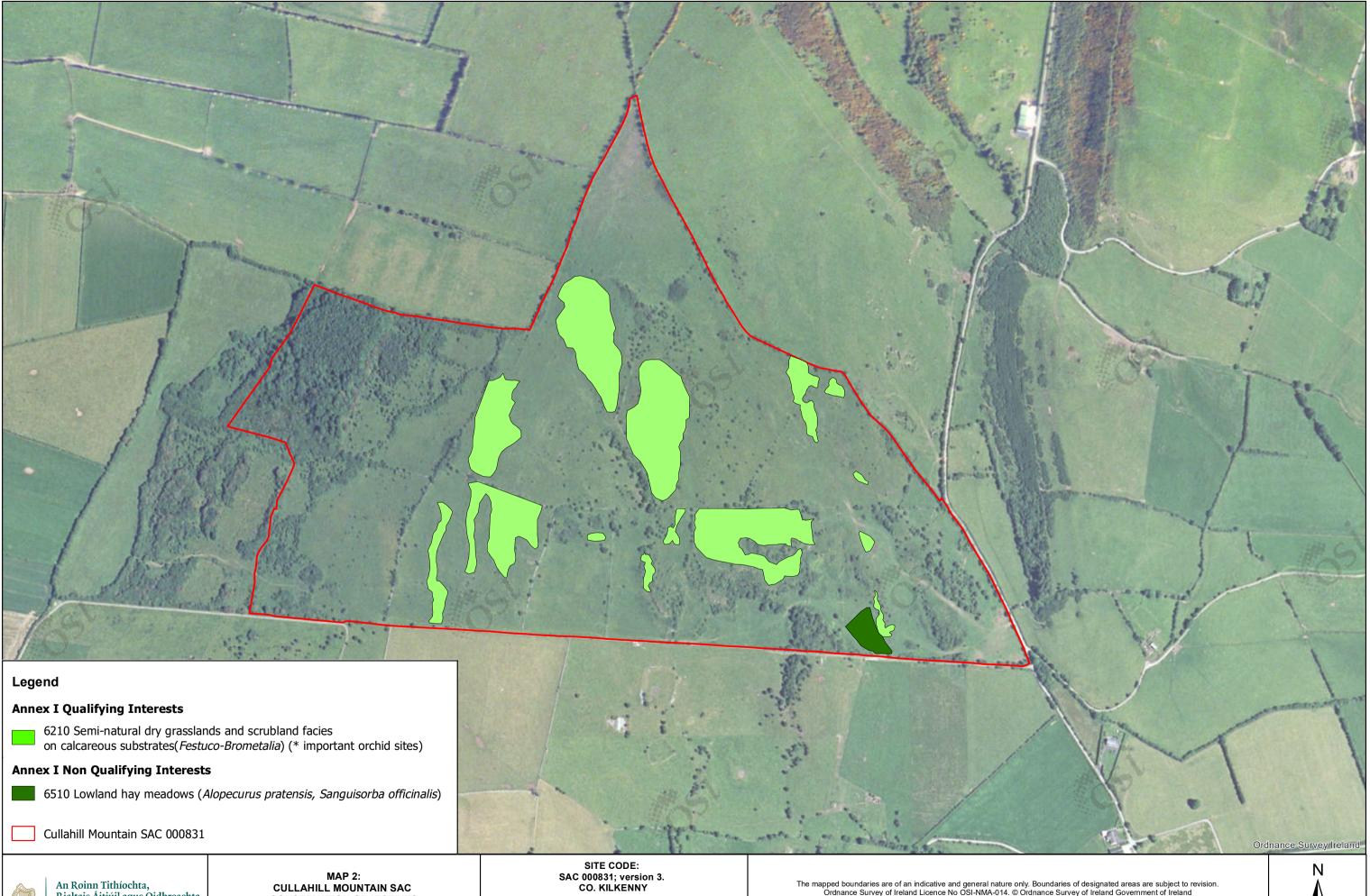
6210 Semi-natural dry grasslands and scrubland facies on calcareous substrates (Festuco-Brometalia) (* important orchid sites)

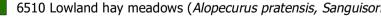
To restore the favourable conservation condition of Semi-natural dry grasslands and scrubland facies on calcareous substrates (Festuco-Brometalia) (* important orchid sites) in Cullahill Mountain SAC, which is defined by the following list of attributes and targets:

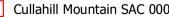
Attribute	Measure	Target	Notes
Habitat area	Hectares	Area stable or increasing, subject to natural processes	Semi-natural dry grasslands and scrubland facies on calcareous substrates (Festuco-Brometalia) (* important orchid sites) in Cullahill Mountain SAC was surveyed as part of the Irish Semi-natural Grasslands Survey (ISGS; O'Neill et al., 2013) and also as part of the Grassland Monitoring Survey (GMS; Martin et al., 2018) in the sub-site Coolnacrutta (ISGS/GMS site code 2500). The habitat had previously been surveyed as part of the Grassland Monitoring Project 2006 (Dwyer et al., 2007). The GMS (Martin et al., 2018) mapped 6.7ha of species-rich calcareous grassland within the SAC. It is important to note that further unsurveyed areas of the habitat may be present within the SAC
Habitat distribution	Occurrence	No decline, subject to natural processes. See map 2 for the grassland areas surveyed by Martin et al. (2018)	Distribution based on the GMS (Martin et al., 2018). Note that further unsurveyed areas of the habitat may be present within the SAC
Vegetation composition: positive indicator species	Number at a representative number of 2m x 2m monitoring stops; within 20m surrounding area of monitoring stops	At least 7 positive indicator species present in monitoring stop or, if 5–6 present in stop, additional species within 20m of stop; this includes at least two 'high quality' positive indicator species present in stop or within 20m of stop	recorded in the habitat in the SAC include mountain everlasting (<i>Antennaria dioica</i>), spring sedge (<i>Carex</i>
Vegetation composition: negative indicator species	Percentage cover at a representative number of 2m x 2m monitoring stops	Negative indicator species collectively not more than 20% cover, with cover of an individual species not more than 10%	Attribute and target based on O'Neill et al. (2013) and Martin et al. (2018), where the list of negative indicator species is presented
Vegetation composition: non- native species	Percentage cover at a representative number of 2m x 2m monitoring stops	Cover of non-native species not more than 1%	Attribute and target based on O'Neill et al. (2013) and Martin et al. (2018)
Vegetation composition: woody species and bracken	Percentage cover at a representative number of 2m x 2m monitoring stops	Cover of woody species (except certain listed species) and bracken (<i>Pteridium aquilinum</i>) not more than 5%	Woody species that can occur above 5% cover are juniper (<i>Juniperus communis</i>), burnet rose (<i>Rosa spinosissima</i>), mountain avens (<i>Dryas octopetala</i>) and hoary rock-rose (<i>Helianthemum oelandicum</i>). However, cover of these species above 25% may indicate transition to another Annex I habitat such as Alpine and Boreal heaths (4060) or <i>Juniperus communis</i> formations (5130). Attribute and target based on O'Neill et al. (2013) and Martin et al. (2018). Bracken and scrub have been noted as common in the habitat (Martin et al., 2018; NPWS internal files)

Vegetation structure: broadleaf herb:grass ratio	Percentage at a representative number of 2m x 2m monitoring stops	Broadleaf herb component of vegetation between 40% and 90%	Attribute and target based on O'Neill et al. (2013) and Martin et al. (2018). Broadleaf herb component of vegetation between 30% and 40% may be allowed to pass on expert judgement (Martin et al., 2018). Particularly high herb cover is a feature over much of this site (NPWS internal files)
Vegetation structure: sward height	Percentage at a representative number of 2m x 2m monitoring stops	At least 30% of sward between 5cm and 40cm tall	Attribute and target based on O'Neill et al. (2013) and Martin et al. (2018)
Vegetation structure: litter	Percentage cover at a representative number of 2m x 2m monitoring stops	Litter cover not more than 25%	Attribute and target based on O'Neill et al. (2013) and Martin et al. (2018)
Physical structure: bare soil	Percentage cover at a representative number of 2m x 2m monitoring stops	Not more than 10% bare soil	Attribute and target based on O'Neill et al. (2013) and Martin et al. (2018)
Physical structure: grazing or disturbance	Area in local vicinity of a representative number of monitoring stops	Area of the habitat showing signs of serious grazing or disturbance less than 20m ²	Attribute and target based on O'Neill et al. (2013) and Martin et al. (2018)









An Roinn Tithíochta, Rialtais Áitiúil agus Oidhreachta Department of Housing, Local Government and Heritage

MAP 2: CULLAHILL MOUNTAIN SAC CONSERVATION OBJECTIVES GRASSLAND HABITATS

Map to be read in conjunction with the NPWS Conservation Objectives Document

0 0.05 0.1 0.2 Kilometres

The mapped boundaries are of an indicative and general nature only. Boundaries of designated areas are subject to revision Ordnance Survey of Ireland Licence No OSI-NMA-014. © Ordnance Survey of Ireland Government of Ireland

Níl sna teorainneacha ar na léarscáileanna ach nod garshuiomhach ginearálta. Féadfar athbhreithnithe a déanamh ar theorainneacha na gceantar comharthaithe. Suirbhéarachta Ordonáis na hÉireann Ceadúnas Uimh OSI-NMA-014. © Suirbhéarachta Ordonáis na hÉireann Rialtas na hÉireann



Date: October 2021